## mapalgo ----CENTER FOR MASSIVE DATA ALGORITHMICS

# The Impacts of Coastal Squeezing on Salt-Meadow Plant Communities in Denmark

### Introduction

Salt meadows are dynamic terrestrial grasslands fringing low wave-energy coast lines. They are protected by law due to their unique flora and fauna. Predictions demonstrate a likely sea-level rise ranging from 0.18 to 1.6 m by year 2100 relative to the current sea level<sup>[1,2,3]</sup>. However, little work has been done to elucidate the effects of such future sea-level rises on saltmeadow plant communities in Denmark. Traditionally, salt meadows are divided into four contiguous community zones each reflecting the local soil salinity<sup>[4]</sup>. In response to a future sea-level rise a landward migration of these communities is likely. Nevertheless, migration will be limited upwards as the upper boundaries of the meadows typically comprise dikes or farm lands, acting as artificial barriers. Consequently, the area between the barrier and the sea including the salt meadows will shrink, a phenomenon called coastal squeezing (Fig. 1). The salt-meadow zones are known to span approximately 15 cm vertically<sup>[5]</sup> emphasizing the need for very fine resolution high accuracy topographic data covering all Denmark in the analysis of this habitat. The aim of this study was to investigate the consequences of coastal squeezing on Danish salt meadows.


Jesper Moeslund Eshøj<sup>1,2</sup>, Lars Arge<sup>2</sup>, Peder Klith Bøcher<sup>3</sup>, Bettina Nygaard<sup>4</sup>, Jens-Christian Svenning<sup>1</sup>.

- Ecoinformatics and Biodiversity Group, Department of Biological Sciences, Aarhus University.
- <sup>2</sup> MADALGO Center for Massive Data Algorithmics, Aarhus University.
- <sup>3</sup> Faculty of Agricultural Science, Aarhus University.
- <sup>4</sup> National Environmental Research Institute, Aarhus University.

### References

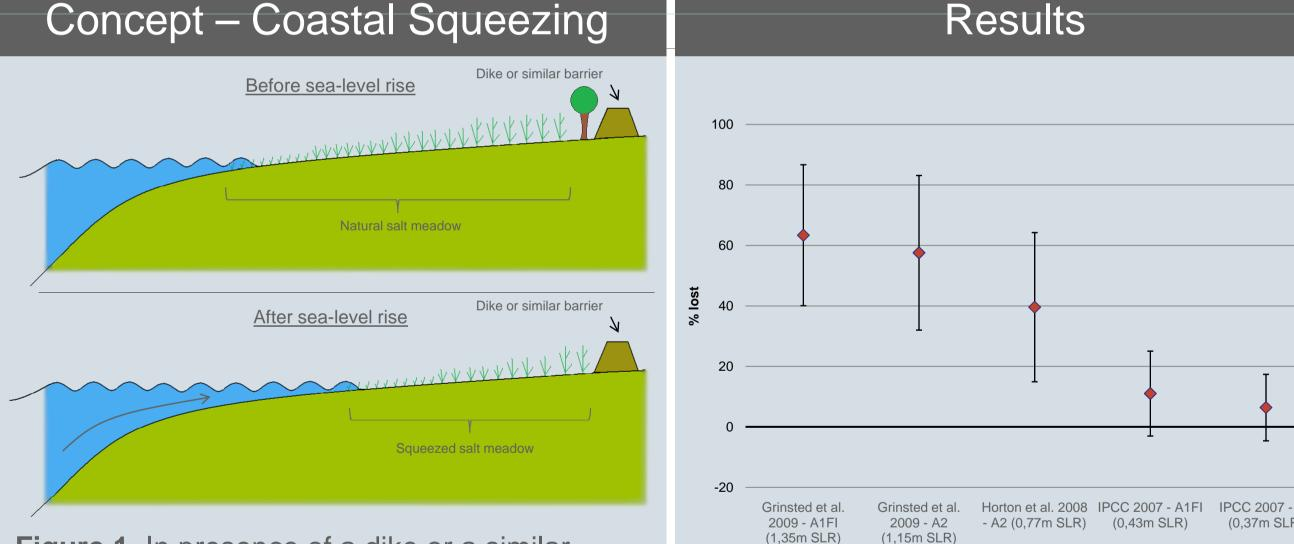
- IPCC (2007). Summary for Policymakers. In: Climate Change 2007: The Physical Science Basis. [1] Contribution of Working Group I to the Fourth Assessment Report of the Intergovernmental Panel on Climate Change [Solomon S., Qin D., Manning M., Chen Z., Marquis M., Averyt K. B., Tignor M. and Miller H. L. (eds)]. Cambridge University Press, Cambridge, UK and New York, USA.
- Horton R., Herweijer C., Rosenzweig C., Liu J., Gornitz V. and Ruane A. C. (2008). Sea Level [2] Rise Projections for Current Generation CGCMs based on the Semi-Empirical Method. Geophysical Research Letters 35, L02715.
- [3] Grinsted A., Moore J. C. and Jevrejeva S. (2009). *Reconstructing Sea Level from Paleo and* Projected Temperatures 200 to 2100 AD. Climate Dynamics, DOI: 10.1007/s00382-008-05,07-2.
- [4] Petersen P. M. & Vestergaard P (1993). Basisbog i Vegetationsøkologi. G. E. C. Gads forlag, Copenhagen, Denmark.
- [5] Sadro S., Gastil-Buhl M. and Melack J. (2007). *Characterizing Patterns of Plant Distribution in a* Southern California Salt Marsh Using Remotely Sensed Topographic and Hyperspectral Data and Local Tidal Fluctuations. Remote Sensing of Environment 110, 226-239.

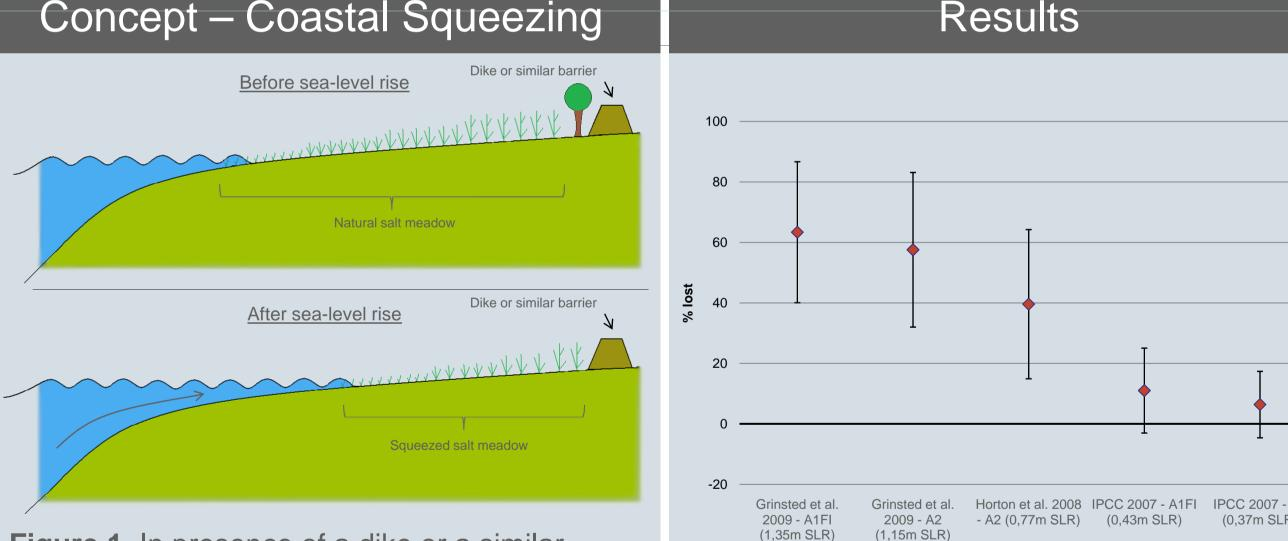
Figure 3. A case study: The response of the four vegetation zones to the five sea-level-rise scenarios in a salt meadow on the island Mandø in the Wadden Sea, Western Jutland. Especially the middle and upper salt meadow will shrink, while the lower salt meadow will gain area.



Plant data from 27 salt meadows throughout Denmark comprising 1118 sample sites were obtained from the national monitoring program (NOVANA). A measure quantifying the average influence of salt was calculated for every sample site. Topographic data were extracted from a completely new national 1.6-m Digital Elevation Model (DEM). Linear and quadratic statistical models relating dominance of salttolerant species to elevation above sea level were developed. Using current and five future sea-level-rise (SLR) scenarios these models were integrated using GIS to visualize and quantify current and future salt-meadow plant community structure. We used five SLR scenarios based on the A2 and the A1FI climate change scenarios<sup>[1]</sup> (Fig 2).







**Ecoinformatics** Group **Biodiversity** 



### Methods

AU

Figure 1. In presence of a dike or a similar barrier the coastal plant communities are unlikely to be able to migrate landwards in case of sea-level rise. This entails a squeezing of especially the uppermost vegetation zones.


### Results

The regression models documented a locality dependent decreasing dominance of salt tolerant species with elevation (adjusted  $R^2 =$ 66 - 68%). When projected onto the five sealevel-rise scenarios the linear regression models predict:

- A pronounced loss of salt-meadow area under the five future sea-level-rise scenarios (Fig. 2).
- The vegetation zones experiencing the most severe losses will be the middle and upper salt meadows, while the lower salt meadows will expand (Fig. 3).

Figure 2. Percent salt meadow area lost unde the five scenarios. Error bars indicate std. dev Mean sea-level rise (SLR) is shown in bracket

MADALGO – Center for Massive Data Algorithmics, a Center of the Danish National Research Foundation



	Conclusion
	Future sea-level rises, especially if exceeding ~50 cm constitute a threat to salt-meadow associated biodiversity in Denmark:
	<ul> <li>Sea-level rise will cause a restructuring of the salt-meadow plant communities.</li> </ul>
s t	<ul> <li>The pronounced loss of total salt meadow area is likely to entail a drastic reduction or even the loss of species or species populations characteristic to salt meadows.</li> </ul>
3	<ul> <li>As the zones primarily lost are the middle and upper salt meadows the species known to inhabit these areas are especially at risk from future sea-level rise.</li> </ul>
	The Salt Meadow
	The Salt Meadow
	The Salt Meadow
	<section-header><section-header></section-header></section-header>
	Photo credits:
	Photo credits: © J. M. Eshaj, Dr.S. D
A2 )	Proto credits: © J. M.

• Sample sites Water Lower salt meadow Middle salt meadow Upper salt meadow Coastal grassland Other